**2021 SCAR SC-HASS Biennial Conference, The Global Antarctic** Kobe University, Japan, 18-19 November 2021

# The vision of the Romanian Iulius Popper regarding the research of Antarctica during his residence in Argentina (1886-1893)

#### Florica Toparceanu, Mihaela Cotta, Iulia Ioana Nita

"Stefan S. Nicolau" Institute of Virology, Bucharest, Romania National Committee of Antarctic Research, Romanian Academy


# **Who was Iulius Popper?**

- a Romanian- born Argentine engineer, explorer, and entrepreneur
- additionally, an astronomer, a linguist a man of all talents
- a geographer and cartographer as he was a member of The Argentinian Institute of Geography and a corresponding member of The Royal Society of Geography in Bucharest, Romania
- he received an engineering degree in Paris

1895

• he developed gold mining activities as well as plans for mapping, colonization and civic organization of Argentine (Tierra del Fuego), for which he issued his own stamps and coins

 Bernard D. Ansel *European Adventurer in Tierra del Fuego: Julio Popper,* The Hispanic American Historical Review, Vol. 50, No. 1, pp. 89-110, 1970
 John R. Spears *The Gold Diggings of Cape Horn: A study of Life in Tierra Del Fuego and Patagonia*, pp.9-10,



Iulius Popper (1857 - 1893) "The Romanian conquistador of Argentina"





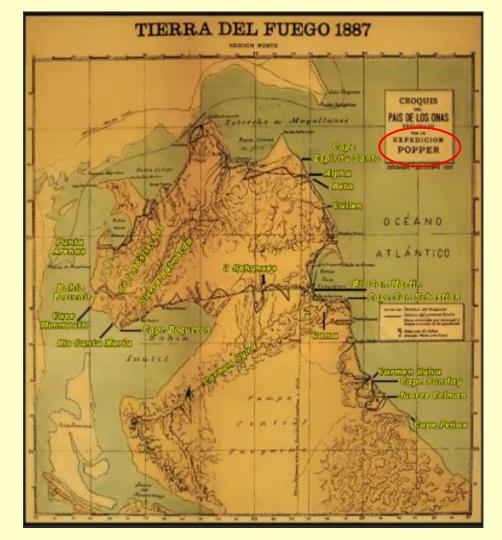
Local stamp

Gold coin

# **The activities of Iulius Popper**

- 1886 the first explorer who crossed the northern part of Tierra del Fuego during the "Expedition Popper"
- 1887 he hold public lectures concerning his expedition to Argentine Geographical Institute, including geographic and ethnographic studies in Tierra del Fuego. To some of the explored places he gave Romanian names, such as: Carmen Sylva, Ureche and Sinaia.
- 1888 he set out to explore the south-eastern area of Tierra del Fuego as well as Antarctic and subantarctic regions

Bernard D. Ansel *European Adventurer in Tierra del Fuego: Julio Popper,* The Hispanic American Historical Review, Vol. 50, No. 1, pp. 89-110, 1970



The map of the land explored by Iulius Popper

# **The Antarctic dream**

▶ 1888 – Popper addressed a memorious and a map of the itinerary to the Ministry of Internal Affairs of Argentina, which was approved by the Government

- he included in his plan the idea of establishing fish markets and research stations

1889 – Popper revealed a brilliant plan for exploring the South regions to the Romanian Geographic Society

- he expressed his interest for the exploration of the Antarctic region and austral seas, emphasizing the significant role of the research in those areas for geographic sciences

he highlighted the possibility to use well equipped ships to navigate to South areas as fishing ships more often crossed the parallel of 60° South
he considered that merging the itinerary of fishing ships and the interest of the passionate young scientists for unexplored areas will be beneficial to science.

| SOCIETATEA GEOGRAFICĂ ROMÂNĂ<br>fundată la 15 iunie, 1875<br>BULETIN<br>fiblicat pari iscilifiea d-lit<br>GEORGE I. LAHOVARI, SECRETAR-GENERAL AL SOCIETĂȚEI<br>Anul el X* TRIM. 2. 1889.   |  |
|---|--|
| PROCES-VERBAL<br>al şedinței Comiteitului <sup>1</sup> 117 Maiŭ 1889.   |  |
| La 3 <sup>1</sup> / <sub>8</sub> ore séra ședința se deschide în localul Mini-<br>sterului de Răsboiù de D. Vice-președinte general Manu,<br>asistat de D. secretar-general G. Lahovari.<br>Sunt presenți la acéstă ședință : D-nii general Barozzi,<br>Aurelian, Dr. Grecescu, Gr. Tocilescu, V. A. Ureche, ca-<br>sierul D. Basset și bibliotecarul D. Sc. Yarca.<br>D. Secretar da citire corespondenței.<br>1) O scrisóre de la D. J. Popper de la El Paramo<br>(Tiera del Fuego), prin care mulțumește de numirea sa ca<br>membru coresp. al Soc., arată lucrările de exploatare pe<br>care le urmărește cu activitate și comunică niște propuneri<br>ce dorește a face la Congr. intern. de geografie din Paris<br>(groupe VI, Voyages et Explorations), (scrisórea se va pu-<br>blica în Buletin).<br>2) O scrisóre din partea Comtelui de Bizemont, pre-<br>ședintele Congr. intern. de geografie.<br>3) O circulară din partea unei Societăți filandeze de |  |
|   |  |
| _   |  |

En considérant le but de cette réunion, je suppose que parmi les différentes questions d'intérêt géographique, la region antarctique et les mers australes, restées relativement occultes aux investigations récentes, formeront plus d'une fois le thème de la discussion.

Les difficultés qui s'opposent à l'exploration de ces regions ainsi que les bénéfices qui resulteraient aux sciences géographiques de leur plus ample connaissance, me font surgir une idée qui à mon avis ne démérite pas d'être prise en considération, et quoique manquant tout-a-fait de l'élaboration qu'elle éxige, je ne vacille pas de vous la communiquer telle comme je viens de la concuvoir.

La rareté des nouvelles qui nous arrivent d'au delà du parallèle 60° S., n'est pas due au manque de navires qui croisent par ces latitudes; bien au contraire, tous les ans, pendand l'été antarctique, les mers du sud sont parcourrues par des volliers bien conditionnés qui se dédient à la pêche de la baleine et principalement à la chasse du phoque ou du loup marin. Cette industrie les mène chaque fois envers des points différents, à la recherche d'endroits qui n'ont pas encore été frequentés et qui par conséquent promettent d'être plus avantageux. Bien souvent, emportés par les tempêtes et les courants marins, ils se voient entraînés envers des endroits jamais visités, incon-

D'autre part il y a des hommes qui se dédient assidument aux investigations scientifiques et dont la plus grande compensation est celle qu'ils trouvent dans la saisfaction que seule la science peut procurer. Il y a des eunes gens qui doués de l'éducation nécessaire, cherchent in terrain pour faire valoir en pratique leurs connaissances, et des hommes instruits qui n'hésiteraient pas un instant l'accepter toute ocasion qui leur servirait à s'éclairer, à néme temps que de contribuer au progrès des sciences. Voici deux éléments héterogènes dont la fusion pro-

duirait des bénéfices indiscutables et je ne crois pas que cette opération soit difficile à éffectuer.

Les capitaines des bateaux-pêcheurs, admettront des passagers toutes les fois qu'ils reçoivent l'indemnisation équivalente, et la personne désireuse d'explorer des régions

Fragments of Popper's letter to the General Secretary G.I. Lahovari of Romanian Geographic Society "Buletinul S.G.R." trim II/1889

# The unfulfilled dream ...

- 1890 1891 Popper explored a few islands in the South-East of the Fuegian archipelago
  - he made public his observations and results within Geographic Society of Argentina
  - he informed the Romanian Geographic Society about his explorations in the South region
- ▶ 1892 Popper's letter to the general secretary G.I. Lahovari of Romanian Geographic Society published in the *Bulet. Geogr. Trim. I.,1892, pg. 31-34*
- 1893 "El Explorador" ship was waiting for I. Popper in port Boca, Buenos Aires, to start the journey to Antarctica. Unfortunately, the same day Popper surprisingly died.

according to Professor Boleslao Lewin, 2 ships ("El Explorador" & "El Griguito") were waiting for Popper and both were his property.
the preparations for an expedition to Antarctica had been already planned as the crew members were designated, such as the captain Carl Jansen, a connoisseur of the South seas, as well as the naturalist Bruno Ansero and other members, carefully selected for the expedition.

Monsieur le Secrétaire de la SOCIÉTÉ GEOGRA-PHIQUE ROUMAINE. GEORGE I. LAHOVARI Monsieur et honoré Collègue, Dans les explorations effectuées jusqu'au mois de Mai

Buenos Aires, 20 Juillet 1891.

dèrnier, par la région sud de la Terre de Feu, j'ai eu l'occasion de déterminer la position de divers cours d'eau et de chaines de montagnes ignorés encore en géographie, et en dehors de quelques découvertes importantes au point de vue économique de cette région, j'ai noué des relations amicales avec les indiens Onas, que d'après un contrant passé avec le guvernement Argentin, j'ai sous ma charge de protéger et de ramener à la vie civilisée. La géographie de cette région, où prédomine la nomenclature Roumaine, renferme également un MONT LAHOVARI qui s'eleve à 833 mètres d'hauteur, désignation que je vous prie de vouloir bien accepter en témoignage de la considération dont vous ètes si digne.

Le 27 de ce mois je ferai connetre le résultat de mes travaux et observations dans une conférance publique que je donnerai à l'Institut Geographique Argentin et que je transmettrai aussi à la Société Géographique de ma chère patrie que j'ai le regret de ne plus voie depuis si longtemps.


A fragment of Popper's letter to the General Secretary G.I. Lahovari of Romanian Geographic Society, "Buletinul S.G.R." trim I/1892

# The itinerary "Popper 1888"

- ➢ After Popper's death a map was found among his documents, which represented the map of the entire Antarctic and subantarctic areas − a white spot with inscription "Región inexplorada. Polo Sud".
- ➢ On the map was precisely lined the itinerary of an expedition, starting from the South of Tierra del Fuego archipelago, reaching the South Shetland Islands, then returning to the starting point.
- ➤ The itinerary had an unequivocal inscription "Popper 1888".
- Popper's notes were preserved in the Archive of Ministry of Internal Affairs of Argentina, "Archivo General de la nacion" and also, described in the biographic work written by Professor Boleslao Lewin.

## **Atlanta – the largest maritime centre**

- In 1893, two months before Popper's death, he had been printing booklets entitled "Atlanta. Project for creation of a maritime centre on the Atlantic coast of Tierra del Fuego".
- The project envisaged the construction of a large maritime centre on the East coast of (Tierra del Fuego) Big Island in order to fully enhance the value of natural wealth of Tierra del Fuego, as well as its close and far regions.
- Based on judicious studies, Popper planned the construction of Atlanta in the bay of San Sebastien.
- ➢ In the project was also included the idea of bringing to Atlanta products from markets organized in the South Shetland archipelago.
- ➢ In the vision of Popper, Atlanta as a valuable economic centre of the region, could stimulate the prosperity and blooming of the entire Fuegian archipelago.
- The launch of the Atlanta project was prepared by Popper through several articles that he had previously published in newspapers, for example "La Prensa" in 11.04.1892.



#### The visions of Iulius Popper in the context of the Antarctic Treaty

Iulius Popper had a pioneering vision on the organization of Antarctic exploration and research expeditions based on international cooperation.

" ... The societies interested in these explorations would designate the person or persons who, following a competency examination, intend to undertake such a journey, and would facilitate the obtaining of the necessary tools and equipment, and at the same time the travel costs for passengers, which will certainly not be too high. Upon returning from the trip, the explorer will present to the society that facilitated his means to undertake the journey, his report, observations and collections ..." A fragment of Popper's letter to the General Secretary G.I. Lahovari of Romanian Geographic Society, "Buletinul S.G.R." trim II/1889

In respect to the Antarctic Treaty, recent ATCM meetings insisted on the international cooperation by facilitating the access of countries without Antarctic infrastructure to the infrastructure of countries with developed infrastructure (several Antarctic stations or icebreaker type ships), in the same time minimizing the impact on the environment by reducing the number of parallel unilateral researches (on the same topic) in the field. Thus, the recent Romanian Antarctic expeditions are examples of international cooperation (with Russia, China, Australia - Memorandum of understanding, Korea, Argentina).

"... Although the obstacles to this idea would not be too great, neither the individual nor society, but an international congress like this in preparation could apply this idea in a fertile manner. This is, in a few words, what, in my opinion, deserves to be drafted and submitted to congressional deliberation. ..." A fragment of Popper's letter to the General Secretary G.I. Lahovari of Romanian Geographic Society, "Buletinul S.G.R." trim II/1889

#### Conclusions

- > Iulius Popper was an engineer of rare attainments, an excellent explorer and a pioneering visioner.
- ➢ For the first time, he explored the land of Tierra del Fuego developing not only the gold mining activities, but also he studied ethnography and geography of the area.
- ➢ Iulius Popper expressed his interest also in the pure scientific exploration of the Antarctic and subantarctic area in a letter sent to the Romanian Geography Society.
- ➢ In 1888, Popper set out the expedition to the extreme South, but later in 1892, he passed away in the same day when the journey to Antarctica would have started.
- Definitely, Iulius Popper was a visioner anticipating the organization of the research expeditions based on international collaborations.